







## VISIT US

The University of Salford is situated just a mile and a half from Manchester city centre and we have excellent transport links, with Salford Crescent train station on campus and regular bus services stopping along the Crescent.

## CAMPUS MAP KEY

-  Food and drink outlets
-  Car Park
-  AEDs (Defibrillators)

### Accommodation

-  Peel Park Quarter
-  John Lester Court
-  Eddie Colman Court

### Main University buildings

- 1** Maxwell Building  
University Health Centre  
 Main Reception
- 2** Maxwell Hall
- 3** Gilbert Rooms
- 4** Peel Building  
 Next to Porters Room Grd Floor
- 5** Newton Building  
 Foyer
- 6** Salford Smart Home
- 7** Cockcroft Building  
Energy House
- 8** Lady Hale Building
- 9** New Adelphi Building  
 Reception (Atrium)
- 10** Clifford Whitworth Library  
 Foyer
- 11** Chapman Building
- 12** School of Science, Engineering and Environment Building (SEE Building)  
 Foyer
- 13** University House  
 Foyer
- 14** Sports Centre
- 15** Faith Centre
- 16** Mary Seacole Building  
 Grd & 2nd Floor Foyer
- 17** Brian Blatchford Building
- 18** Busy Bees Childrens Nursery
- 19** Allerton Building  
 Main Reception
- 20** Podiatry Clinic
- 21** Energy House 2.0
- 22** Joule House
- 23** The Old Fire Station Café
- 24** Alumni House
- 25** The Old Fire Station  
 Foyer
- 26** Crescent House  
 Foyer
- 27** University of Salford (MediaCity)  
 Behind Reception in Foyer

